Farm Care Using Machine Learning & AI

Akshad Korle¹, Devanshu Doijod², Ibrar Ansari³, Ujjwal Lanjewar⁴, Dr. Suman Sen Gupta⁵

^{1,2,3,4}School of Science, G H Raisoni University, Amravati, Maharashtra, India
⁵G H Raisoni University, Amravati, Maharashtra, India

ABSTRACT

The "Farm Care" is an AI-based project for user assistance. It refers to a wide range of actions and procedures used to keep agricultural operations sustainable, productive, and healthy. To guarantee the best possible growth and yield, it entails managing the environment, livestock, and crops. Soil management, disease and insect prevention, irrigation, nutrient management, are important facets of farm care. It also entails putting best practices for resource efficiency, conservation, and compliance with regulations into action. In addition to increasing output and profitability, good farm management promotes environmental conservation and the welfare of rural people. It provides users with an intuitive interface to developed using Java for robust backend support, CSS for engaging and responsive front-end design, and Python for advanced data analysis and recommendation systems. With features like Soil management, disease and insect prevention, irrigation, nutrient management, "Farm Care" enhances the user experience.

KEYWORDS: Farm care, Soil management, Data analysis, Recommendation system, Artificial intelligence, Irrigation, Welfare of rural people, Resource efficiency

Technologies

Research and

- PYTHON Python is an interpreter, object-oriented, high level, dynamically semantic programming language. 2456-6470
- Machine Learning Decisions on which crop species to plant and what tasks to complete during the growing season are influenced by machine learning in agriculture.

I. INTRODUCTION

Welcome to "Farm Care", an inventive artificial intelligence project that aims to transform agricultural operations through all-encompassing user support. Promoting profitable, healthy, and sustainable farming methods is the main goal of this state-of-theart platform. "Farm Care" enables farmers to optimize their operations and achieve the highest potential growth and productivity by leveraging the power of technology.

Fundamentally, "Farm Care" refers to a wide range of actions and processes that address the complex requirements of agricultural management. This covers fertiliser management, irrigation, disease and pest control, and more. With its integration of conservation, resource efficiency, and regulatory compliance best practices, "Farm Care" elevates the bar for farm management. *How to cite this paper:* Akshad Korle | Devanshu Doijod | Ibrar Ansari | Ujjwal Lanjewar | Dr. Suman Sen Gupta "Farm Care Using Machine Learning & AI"

Published in International Journal of Trend in Scientific Research and Development (ijtsrd), ISSN: 2456-6470, Valuese 8 Laure 5



Volume-8 | Issue-5,

October 2024, pp.777-784, URL: www.ijtsrd.com/papers/ijtsrd69450.pdf

Copyright © 2024 by author (s) and International Journal of Trend in Scientific Research and Development

Journal. This is an Open Access article distributed under the



terms of the Creative Commons Attribution License (CC BY 4.0) (http://creativecommons.org/licenses/by/4.0)

It has a user-friendly interface that makes complicated agricultural operations easier. It was created with Python for powerful data analysis and recommendation algorithms, CSS for an interesting and responsive front-end design, and Java for strong backend support. "Farm Care" improves the user experience by providing tools like disease detection, soil testing, and customized guidance, empowering farmers to make informed decisions.

It also help farmers that use "Farm Care" can improve productivity and profitability while simultaneously promoting environmental preservation and the welfare of rural communities. Our goal is to provide everyone with access to sustainable farming methods so that future generations can benefit from a healthy planet. Come celebrate with us the "Farm Care" of farming's future. Smart farming uses cutting-edge, contemporary technology to support precision agriculture and gives farmers the ability to remotely monitor their plants. The automation of sensors and machinery has increased the efficiency of the farming staff, which benefits agricultural activities including crop yields and harvesting [16]. Agriculture undergoes a technological revolution as a result of the technologies that replace manual farming practices with automated machinery. Today's agricultural technology has changed farming practices, and the Internet of Things has revolutionized traditional methods.

Objectives :

- To develop an AI-based platform that provides comprehensive user assistance for sustainable, productive, and healthy agricultural operations.
- Improve farmer's crop production.
- Give farmers professional advice on managing their soil, preventing diseases and insects, managing nutrients, and watering.
- To create an engaging and responsive front-end design using CSS to enhance user experience.

II. RELATED WORK:

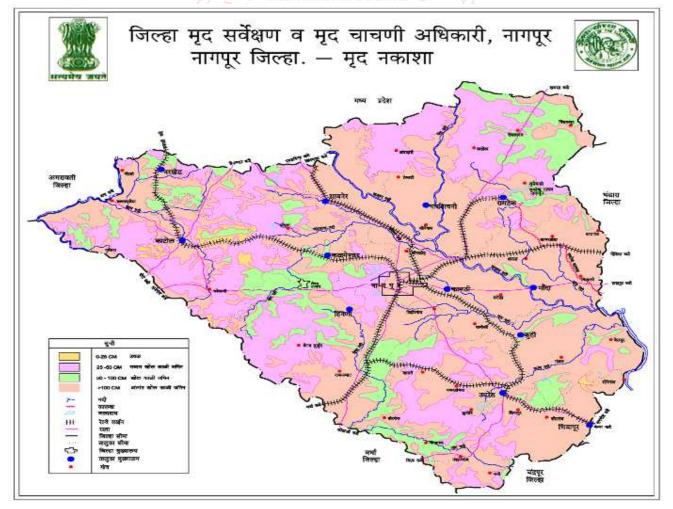
The study area's location:

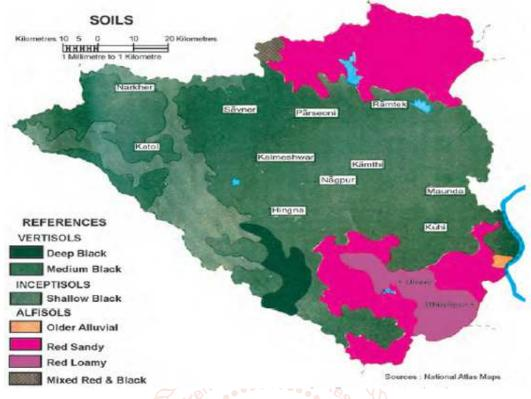
The study area lies between $20^{\circ} 35'$ to $21^{\circ} 44'$ N and $78^{\circ} 15'$ to $79^{\circ} 40'$ E, eastern part of Maharashtra state, close to the geographical centre of India. It is a portion of the clayey soil in western southern part, clay loam and sandy clay found in eastern part and sandy clay loam found in north and south-east region of Nagur. With a mean annual maximum of 27° C, also the average yearly temperature is 27° C. Because of the high annual rainfall of roughly 1064.1 mm, there is higher precipitation.

Soil samples collection and analysis:

A broad range of soil textures, including clayey soil, clay loam, and sandy clay loam, are present in the research area due to the consecutive layers of profile. The research area was split into multiple sectors: The percentage of alluivial soil present in Nagpur is about 5%, percentage of basalt soil (Deccan trap) is 49%, percentage of lamta soil is 1%, percentage of Gondwana soil is 10% and percentage of archeans soil is 35%. In order to cover the various soil types in the study region, one hundred surface soil samples (0–10 cm) have been collected.

Resource Optimization and risk management.

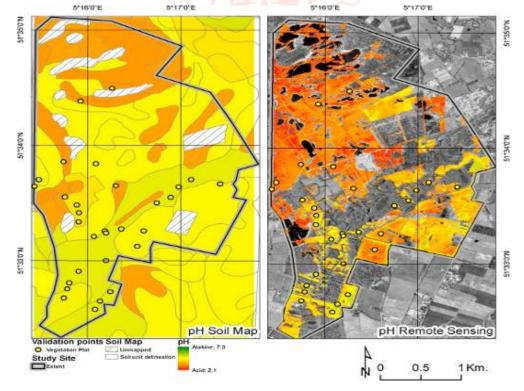




Remote sensing data collection & pre-processing:

On the same day, two different types of satellite photos were captured. Instead of using Landsat 8, the 30 m spatial resolution Landsat 7 ETM+ image is utilized since it shows no clouds on the day of the field visit. Another reason is that the research area is in the middle of the scene, meaning that no issues with faulty lines coexist. To determine the soil moisture content, Sentinel-1 (ESA SAR) was utilized, which has a spatial resolution of 10 m. A number of procedures are involved in pre-processing, such as picture calibration and filtering (using Lee speckle filtering to eliminate dark spots and speckles; Lee et al., 1999).

Farmers can assess crop health by gathering information on vegetation indices, chlorophyll content, and water stress. By using this information, agricultural producers can maximize crop output and reduce resource consumption by making well-informed decisions about irrigation, fertilization, and pest control.



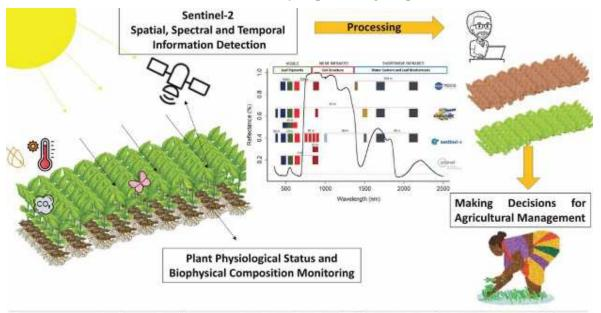
III. PRAPOSED WORK:

A. Global Positioning System (GPS):

Latitude, longitude, and elevation data are precisely recorded by GPS. In order for GPS receivers to calculate their location in real time and offer continuous positions while moving, Global Positioning System satellites must emit signals. Farmers can use the precise location information to find field data, like weeds, pest occurrence, soil type, and other obstacles, at the exact place. In order to apply the required inputs (seed, fertilizer, herbicide, pesticide, and water) to a specific field, the system makes it easier to identify different field locations.

B. Sensor Technology:

Numerous elements, including soil moisture, nutrient availability, light exposure, humidity, rainfall totals, leaf colour, and more, all have an impact on a plant's health. By keeping the ideal temperature and light level, as well as by micro irrigating to save water and energy, the plants are kept under observation. Numerous characteristics are detected by various sensors. The sensor detects changes if they go over a threshold and sends the information to the microcontroller, which then takes the necessary steps to bring the parameter back to its ideal level.



Remote sensing for agriculture monitoring: Sentinel-2 features and precision agriculture

C. Geographic Information System (GIS):

In order to create maps and study characteristics and geography for statistical and spatial approaches, the GIS consists of hardware and software that are designed to provide compilation, storage, retrieval, attributes analysis, and location data [62]. The GIS database establishes the relationship between elements that affect a crop on a specific farming field and gives information on field soil types, nutrient status, topography, irrigation, surface and subsurface drainage, quantity of chemical applications, and crop yield [63]. The GIS is used for more than just storing and displaying data; it also evaluates current and alternative management by combining and modifying data layers to aid in decision-making.

D. Crop Management:

Data on soil changes and crop performance impacted by field topography can be obtained from satellite imagery. Consequently, farmers are able to precisely monitor the production factors seeds, fertilizer, and pesticides that lead to increased yields and efficiency.

At the regional level, the information is provided almost instantly thanks to the satellite pictures' temporal revisit frequency and spatial coverage. Particularly in red and near-infrared combinations (vegetation indices) to monitor green foliage, the spectral reflectance properties of vegetation predict the relationship between the spectral features of crops and their biomass/yield tests. Because leaf area and crop productivity are strongly associated, the normalized difference vegetation index (NDVI) is the most often used indicator of these two parameters.



Because of its strong relationship to the leaf area index (LAI) and photosynthetic activity of green vegetation, the normalized difference vegetation index (NDVI) is the most often used indicator to evaluate the health of the vegetation and crop productivity. The interpretation of indications obtained from remote sensing by contrasting the current crop status with that of prior or typical seasons is the basis of crop monitoring techniques. In some cases, crop production can be estimated ahead of harvest time thanks to the correlation between biomass and vegetation indices [66]. The more complex functionalities made possible by automated field management include the automated data acquisition, processing, monitoring, decision-making, and management of farm operations including the fundamental tasks of crop production (yields), profits and losses, farm weather prediction, field mapping, and soil nutrient tracking.

FUT

A. Soil and plant sensors:

Sensor technology, a key component of precision agriculture, gives data on the fertility, water status, and soil qualities. As a result, new sensors have been created that differ from those that are currently on the market and are based on desirable properties. Plant wearables and soil sensors track physical and chemical signals in the soil in real time, including temperature, pH, moisture content, and pollutants. The data they offer helps farmers improve crop development conditions, combat biotic and abiotic challenges, and boost yields. The most crucial elements for crop production are nitrogen (N), potassium (K), phosphorus (P), and soil organic matter (SOMs).

The nitrogen content of both surface and deep soil is measured spatially using NIR reflectance-based sensors. By evaluating the soil's spectral reflectance in the infrared and visible wavelength areas, SOM is estimated depending on the best wavelengths. Using NIR spectrophotometry technology, the soil's nitrogen and phosphorus contents are anticipated. Since ECa is sensitive to variations in soil texture and salinity, the soil apparent electrical conductivity (ECa) sensors continuously gather data on the field surface. Optoelectronic, acoustic, impedance, and nanostructured biosensors are used to identify soil insects and pests.

B. Yield Monitor:

The set of sensors and other parts that manage integration and interaction components—such as a computer, data storage device, and user interface are called yield monitors. The force of mass or volume of grain flow is evaluated by the sensor to continually measure yield. The idea behind the mass flow sensor was to measure the energy that rebounds after being struck by microwave energy beams. GPS receivers in yield monitors use location yield data to generate yield maps.

To display real-time harvest data, the yield monitor is mounted atop a harvester, connected to a mobile app, and it automatically uploads data to a web platform. Farmers can export more farm management data for examination, and the software can create and share excellent yield maps with an agronomic. Fruit growth is regarded as one of the most important factors in the crop developing stage in horticulture crops, providing precise information about the quantity and quality of food produced. Color photos are used to monitor fruit conditions in order to determine when to harvest, target the appropriate market, and estimate fruit maturity. One method for tracking agricultural yields across large areas in real time is the use of satellite pictures.

Tools for AI and Machine Learning: AI/ML Frameworks:

TensorFlow: Used to create machine learning models for tasks like soil analysis, yield prediction, and crop disease detection.

PyTorch: Used to train deep learning models for things like crop health and pest identification through images.

Scikit-learn: For easier machine learning assignments like yield prediction or best-practice planting schedule recommendations.

Keras: It is an approachable deep learning framework are For mobile applications, use Swift/Kotlin, Flutter, or

Pre-programmed AI Models:

Google Cloud AutoML: Especially helpful for picture and object detection (e.g., identifying plant diseases) for creating bespoke AI models.

Microsoft Azure Cognitive Services: pre-configured AI models for tasks related to farm management, such as computer vision and natural language processing.

AWS SageMaker: For creating, honing, and implementing cloud-based machine learning models.

Data Sources & Sensors (IoT Integration): Internet of Things Sensors:

Sensors for the soil (pH, moisture, etc.) weather stations for monitoring the climate in real time Satellites or drones for crop imaging from the air AI models are linked to smart irrigation systems to enable automated watering.

Tools for Data Processing:

For processing and broadcasting real-time data from drones, Internet of Things sensors, and other data sources, use Apache Spark or Kafka.

Time-series databases, such as InfluxDB, are used to store and analyze trends over time in sensor data, such as temperature and soil moisture.

AI Use Cases for the Farm Care Application: **Image Recognition System:**

AI-based computer vision models trained on photos of healthy and sick crops are used to detect pests and diseases.

Crop health, growth rates, and abnormalities can be tracked using drones and cameras to take pictures that AI models can process.

NLP, or natural language processing:

AI chatbots: Giving farmers suggestions or guidance on farm management.

Voice assistance: AI-driven voice interfaces that can be used to manage Internet of Things equipment or to deliver real-time farm status updates.

Automation and Assisting with Decisions:

AI is being used to automate farm machinery, including drones, autonomous tractors, and other devices that run on AI algorithms.

AI decision support systems: Based on data analysis, AI models indicate the best times to harvest crops, rotate crops, or apply fertilizer.

Tools for Application Development: Front-end Programming:

For web-based interfaces, use Vue.js, Angular, or React.

that is frequently combined with TensorFlow. DevelopReact Native

Development of Backend:

For creating server-side APIs, you can use Python (with Django or Flask), Node.js (Express), or Java (Spring Boot).

Database Administration:

SQL databases for storing organized agricultural data, such as PostgreSQL or MySQL.

MongoDB and other NoSQL databases are useful for managing unstructured data, like sensor feeds and drone footage.

Deployment and Monitoring of AI Models: Deployment Platform Models:

AI models can be deployed and containerized in scalable settings using Docker or Kubernetes. TensorFlow Serving, also known as TorchServe: For providing farm care applications with trained models as APIs.

Tools for Model Monitoring:

Grafana or Prometheus: For tracking the effectiveness of AI models, especially those that incorporate realtime data from sensors or drones.

Machine Learning flow:

For monitoring model trials, installations, and evaluations of performance.

IV. RESULT ANALYSIS:

The "Farm Care" project is a noteworthy development in the use of machine learning and artificial intelligence in agricultural settings. The platform encourages sustainable farming practices while also increasing farm output with its extensive user help. Agricultural parameters including crop performance, soil health, and resource utilization can now be precisely monitored and managed thanks to the integration of technologies like GIS, sensor systems, and IoT.

"Farm Care" provides a user-friendly interface with sophisticated data analysis and recommendation systems created in Python, responsive front-end design using CSS, and strong back-end support in Java. This gives farmers the information they need to maximize crop productivity while protecting the environment and maintaining the welfare of rural communities.

V. CONCLUSION:

Farm Care" is a noteworthy development in agricultural management that combines sustainable farming methods with technology to improve farming production and efficiency. It gives farmers the ability to maximise their productivity while emphasising environmental stewardship by employing state-of-theart equipment and techniques.

Advantages:

- Enhanced Efficiency: Automation and smart farming technologies streamline operations, reducing labor costs and increasing crop yields.
- Data-Driven Decision Making: Access to realtime data and analytics allows farmers to make informed choices about irrigation, fertilization, and pest control, leading to better resource management.
- Sustainability: "Farm Care" promotes environmentally friendly practices, supporting soil health, biodiversity, and the conservation of natural resources.
- User-Friendly Interface: The platform's intuitive design ensures that farmers, regardless of technical expertise, can easily access and utilize its features

Restriction:

Technology Dependence: Increased reliance on technology may lead to challenges if systems fail or if there is a lack of internet connectivity in rural areas.

- Initial Costs: Implementing advanced technologies and systems can require significant upfront investment, which may be a barrier for small-scale farmers.
- Training Requirements: Farmers may need training to effectively use the platform, which could pose an additional challenge for those less familiar with technology.
- Data Privacy Concerns: The collection and analysis of agricultural data raise potential privacy issues that need to be addressed.

VI. REFERENCES:

[2]

- M.J. Carrer, H.M. de Souza Filho, M.D.M.B. Vinholis, C.I. Mozambani "Precision agriculture adoption and technical efficiency: an analysis of sugarcane farms in Brazil Technol. Forecast. Soc. Change", 177 (2022)", Article 121510 [View PDF] [View article] [View in Scopus] [Google Scholar]
 - D.C. Rose, J. Chilvers "Agriculture 4.0: broadening responsible innovation in an era of smart farming Front. Sustain. Food Syst"., 2 (2018), p. 87 [View in Scopus] [Google Scholar]
- [3] Srisruthi, S.; Swarna, N.; Ros, G.M.S.; Elizabeth, E." Sustainable agriculture using eco-friendly and energy efficient sensor technology." In Proceedings of the 2016 IEEE International Conference on Recent Trends in Electronics, Information & Communication Technology (RTEICT), Bangalore, India, 20– 21 May 2016; IEEE: Bangalore, India, 2016; pp. [Google Scholar] [CrossRef]
- [4] G. Sponchioni, M. Vezzoni, A. Bacchetti, M. Pavesi, F.M. Renga "The 4.0 revolution in agriculture: a multi-perspective definition Summer School F. "Turco-Industrial Systems Engineering (2019)", [View in Scopus] [Google Scholar]
- [5] Erdoğan Assessing farmers' perception to Agriculture 4.0 technologies: a new interval-valued spherical fuzzy sets based approach Int. J. Intell. Syst., [View at publisher] [Crossref] [View in Scopus] [Google Scholar]
- [6] Reddy, T.; Dutta, M. Impact of Agricultural Inputs on Agricultural GDP in Indian Economy. *Theor. Econ. Lett.* 2018, 8, 1840– 1853. [Google Scholar] [CrossRef]
- [7] Patil, K.A.; Kale, N.R. A "model for smart agriculture using IoT." In Proceedings of the

2016 International Conference on Global Trends in Signal Processing, Information Computing and Communication, Jalgaon, India, 22–24 December 2016; IEEE: Jalgaon, India, 2016;. [Google Scholar] [CrossRef]

- [8] Shi, X.; An, X.; Zhao, Q.; Liu, H.; Xia, L.; Sun, X.; Guo, Y. State- of- the- Art Internet of Things in Protected Agriculture. *Sensors* 2019,. [Google Scholar] [CrossRef]
- [9] King, T.; Cole, M.; Farber, J.M.; Eisenbrand, G.; Zabaras, D.; Fox, E.M.; Hill, J.P. Food safety for food security: Relationship between global megatrends and developments in food safety. *Trends Food Sci. Technol.* 2017, 68, 160–175. [Google Scholar] [CrossRef]
- [10] Kong, Q.; Chen, H.; Mo, Y.L.; Song, G. Realtime monitoring of water content in sandy soil using shear mode piezoceramic transducers and active sensing-A feasibility study. *Sensors* 2017, *17*, 2395. [Google Scholar] [CrossRef]
- [11] Yunus, M.A.M.; Mukhopadhyay, S.C. Novel [Planar Electromagnetic Sensors for Detection of Nitrates and Contamination in Natural Water Sources. *IEEE Sens. J.* 2011, *11*, 1440–1447. [Google Scholar] [CrossRef]
- [12] G. Gagliardi, M. Lupia, G. Cario, F. Cicchello Gaccio, V. D'Angelo, A.I.M. Cosma, A. [19] Casavola An internet of things solution for smart agriculture Agronomy, 11 (11) (2021), [View at publisher] [Crossref] [View in Scopus] [Google Scholar]
- [13] W. Liu, X.F. Shao, C.H. Wu, P. Qiao A systematic literature review on applications of information and communication technologies and blockchain technologies for precision agriculture development J. Clean. Prod., 298 (2021), Article 126763 [View PDF] [View article] [View in Scopus] [Google Scholar]

- [14] Albaum, G. (1997). The Likert scale revisited. Market Research Society Journal, 39(2), 1–21
 [View] [Google Scholar]
- [15] ACIAR. (2016). Management of nutrients for improved profitability and sustainability of crop production in Central Myanmar. Retrieved from https://www.aciar.gov.au/project/SMCN-2014-044 Google Scholar
- [16] V. Saiz-Rubio, F. Rovira-Más From smart farming towards agriculture 5.0: a review on crop data management Agronomy, 10 (2) (2020), [View at publisher] [Crossref] [View in Scopus] [Google Scholar]
- Siddharth, D.K. Saini, A. Kumar Precision Agriculture with Technologies for Smart Farming towards Agriculture 5.0. Unmanned Aerial Vehicles For Internet Of Things (IoT) Concepts, Techniques, and Applications (2021), [View at publisher] [Crossref] [Google Scholar]
- [18] Lajoie-O'Malley, K. Bronson, S. van der Burg,
 L. Klerkx The future (s) of digital agriculture and sustainable food systems: an analysis of high-level policy documents Ecosyst. Serv., 45
 [2020], Article 101183 [View PDF] [View Scienarticle] [View in Scopus] [Google Scholar]
 - Nuthall P (2011a) Common methods used in the analysis of farming systems. CAB Rev Perspect Agric Vet Sci Nutr Nat Resour 6(040):1–7. doi:10.1079/pavsnnr20116040. https://gsda.maharashtra.gov.in/nagpur-district
- [20] भूजल सर्वेक्षण आणि विकास यंत्रणा, महाराष्ट्र शासन, भारत यांचे हे अधिकृत संकेतस्थळ आहे. सर्व अधिकार सुरक्षित. Powered By: TechBeats Software Pvt Ltd.